

Presenters

Kennly Asato Deputy

Emergency Preparedness and Response

Lauren Freelander

Environmental and Spatial Epidemiologist

Environmental Epidemiology & Toxicology

The Basics

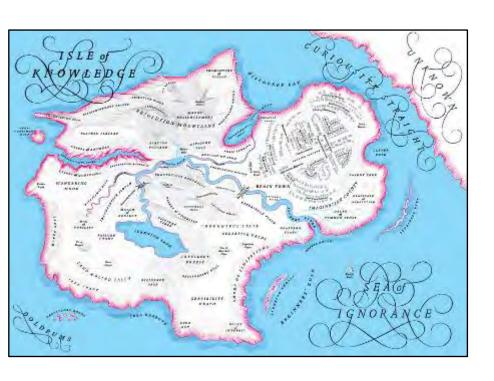
Okay, we are going with the info we have. Good luck, everyone.

Preparing for Tactics Planning the Planning Meeting Meeting Meeting Preparing IAP Prep & for the Approval **Tactics** Meeting Command & General Staff Operations Briefing Meeting IC/UC **Execute Plan New Ops** Develop/Update **Period Begins** & Assess Objectives Progress Meeting Initial IC/UC Meeting Incident Brief Using ICS-201 Initial Response & Assessment Notifications Incident/Event

Is this right?!

WTH?!

The Struggle is Real



- Struggle of finding useful visual and maps to aid in planning efforts
- Challenge of having to compare data across maps during a response
- Challenge of sharing maps and visuals with external partners
 - Firewall issues
 - File size limitations

Washington Tracking Network (WTN)

- Public website where people can use data to learn about and address public health concerns
- Originally created for Environmental Public Health data (e.g. Air Quality, Cancer, Asthma, Drinking Water)
- Ability to see trends over time, information by location and overlay data on a map

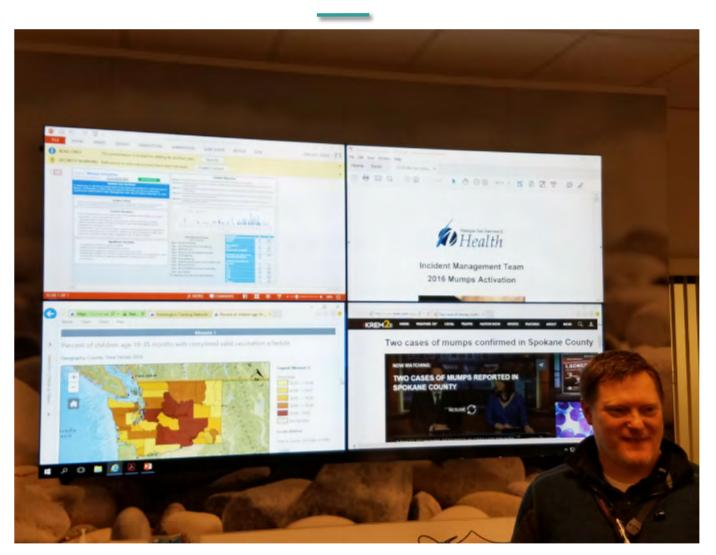
Benefits of Using WTN

- Data is available to the public
- Data is only updated internally- not anyone can make changes to it

Ability to view existing data and map layers with our own data



WTN in Action!





The Washington Tracking Network (WTN)

WTN.DOH.WA.GOV









Q.

You and Your Family Community and Environment Licenses, Permits and Certificates Data and Statistical Reports

Emergencies

For Public Health and Healthcare Providers

★ Data and Statistical Reports > Environmental Health > Washington Tracking Network (WTN).

Washington Tracking Network (WTN) Air Quality Asthma Biomonitoring Birth Outcomes Body Mass Index. Cancer Carbon Monoxide Climate Change Community Characteristics **Drinking Water** Heart Attack Heat Stress Infectious Diseases Information by Location

Injury

Washington Tracking Network (WTN)

Welcome to WTN, your source for environmental and public health data.

Search WTN Data

Sort, export, chart and map data for environmental and public health measures. Search data now



Information by Location (IBL)

Explore community rankings for topics such as health disparities (differences) and lead exposure risk. View Information by Location tool now.



WTN Dashboards

View WTN data in a new way. Like our current tools, these <u>dashboards</u> have maps, charts and graphs. You can see these features in the same view.



WTN On The Go

Use your phone or tablet to view our new <u>tool</u> for environmental health topics, such as radon. Touch the maps to see data for your community.



Learn More

Learn about WTN topics by clicking on the topics to the left. Or, visit our topic page.









Q,

You and Your Family Community and Environment Licenses, Permits and Certificates Data and Statistical Reports

Emergencies

For Public Health and Healthcare Providers

★ Data and Statistical Reports > Environmental Health > Washington Tracking Network (WTN).

Washington Tracking Network (WTN) Air Quality Asthma Biomonitoring Birth Outcomes Body Mass Index. Cancer Carbon Monoxide Climate Change Community Characteristics **Drinking Water** Heart Attack Heat Stress Infectious Diseases Information by Location Injury

Washington Tracking Network (WTN)

Welcome to WTN, your source for environmental and public health data.

Search WTN Data

Sort, export, chart and map data for environmental and public health measures. Search data now



Information by Location (IBL)

Explore community rankings for topics such as health disparities (differences) and lead exposure risk. View Information by Location tool now.



WTN Dashboards

View WTN data in a new way. Like our current tools, these <u>dashboards</u> have maps, charts and graphs. You can see these features in the same view.



Use your phone or tablet to view our new <u>tool</u> for environmental health topics, such as radon. Touch the maps to see data for your community.



Learn More

Learn about WTN topics by clicking on the topics to the left. Or, visit our topic page.

MOBILE FRIENDLY APPLICATION

Goal: Make it easier for the public, particularly vulnerable populations, to get access to real-time information and resources during an emergency event

Goal: Make it easier for the public, particularly vulnerable populations, to get access to real-time information and resources during an emergency event

Emergency events include:

- Wildfires
- Extreme heat days

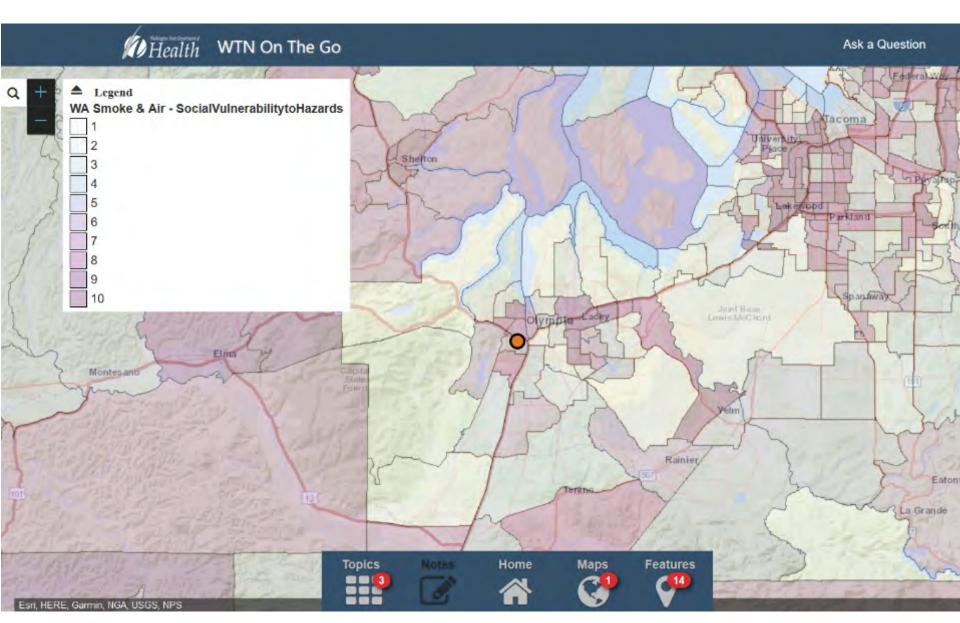
Goal: Make it easier for the public, particularly vulnerable populations, to get access to real-time information and resources during an emergency event

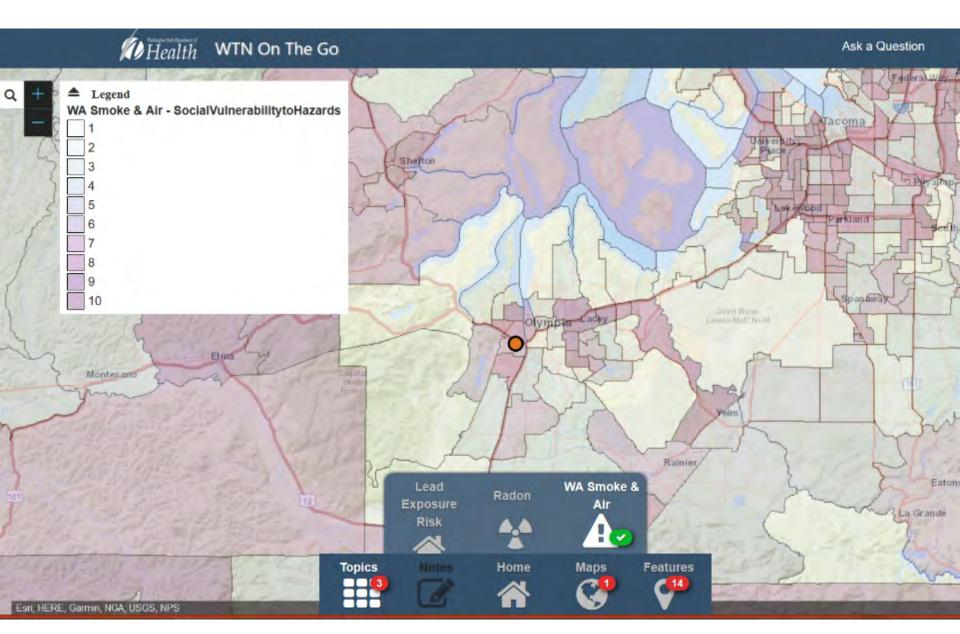
Emergency events include:


- Wildfires
- Extreme heat days

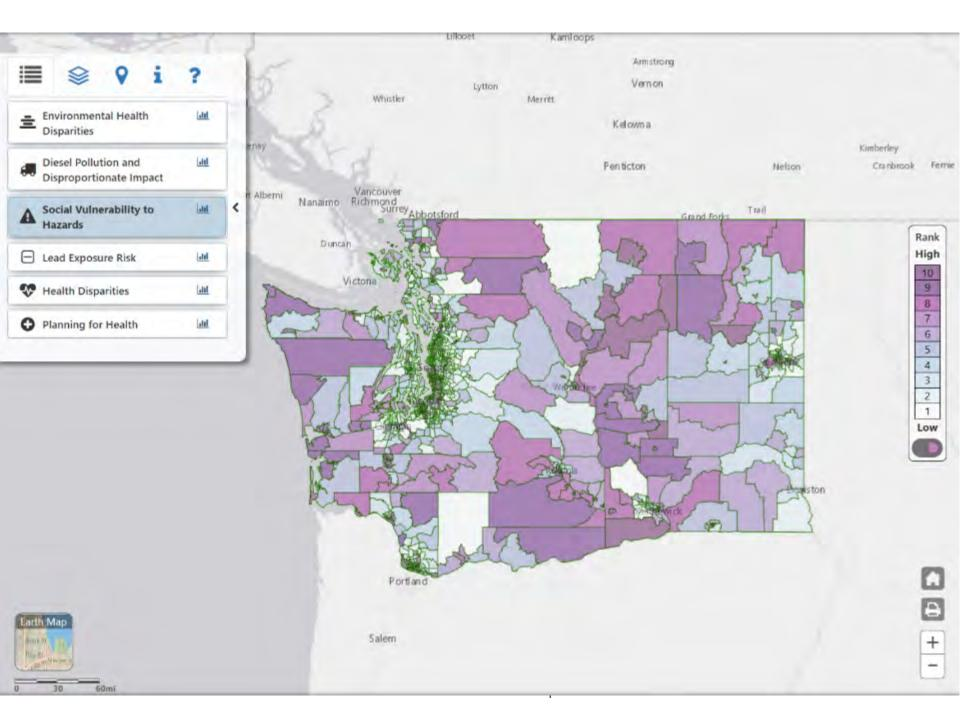
Two versions of the display:

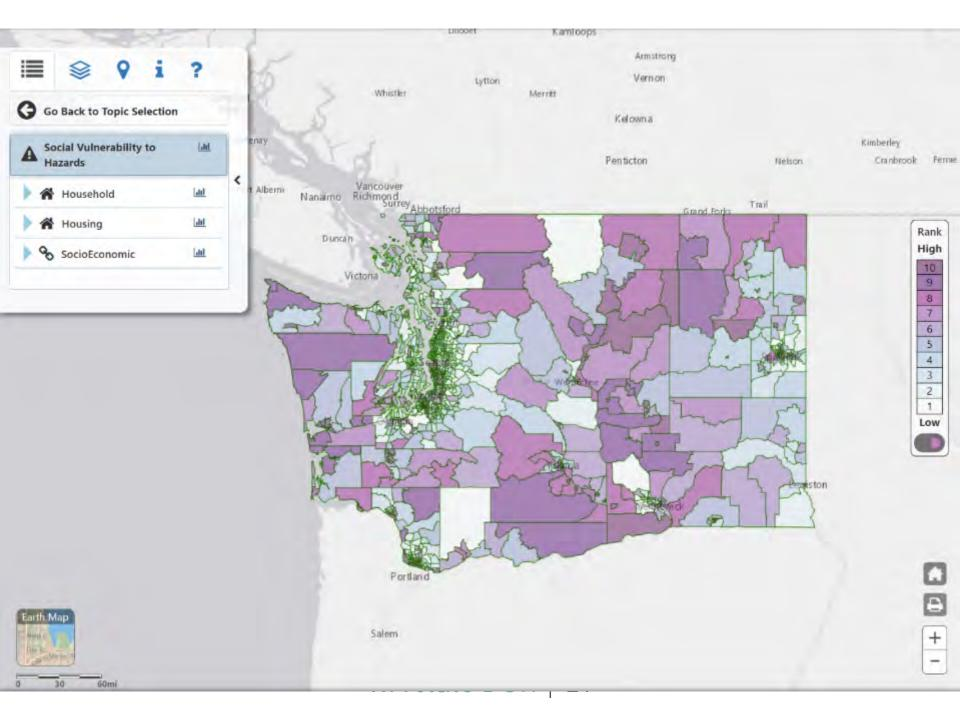
- External display for the public
- Internal display for EPR staff use

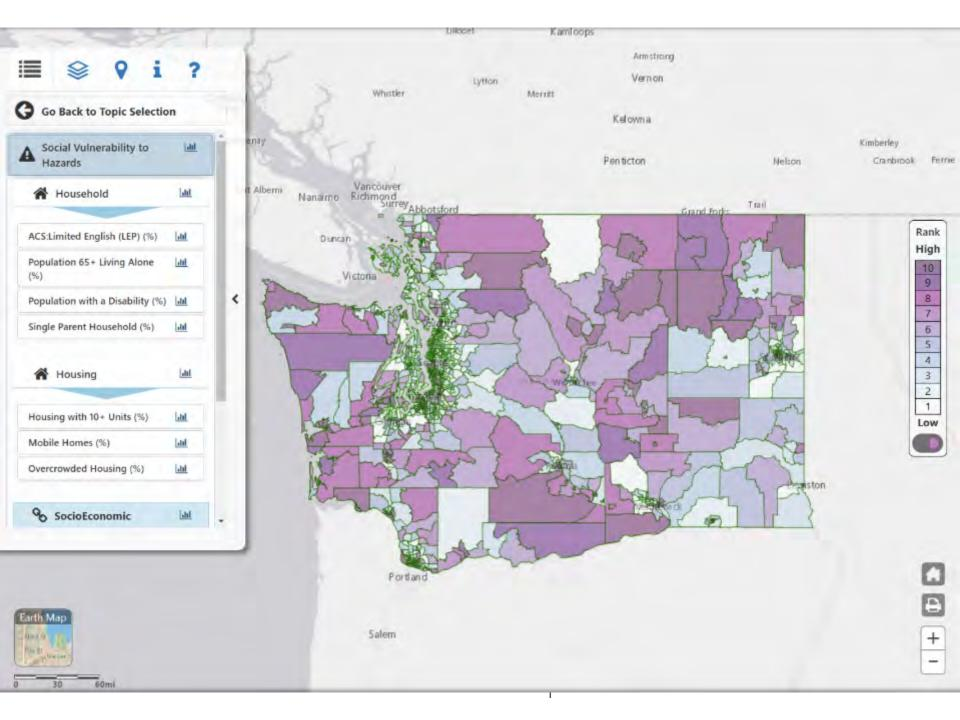


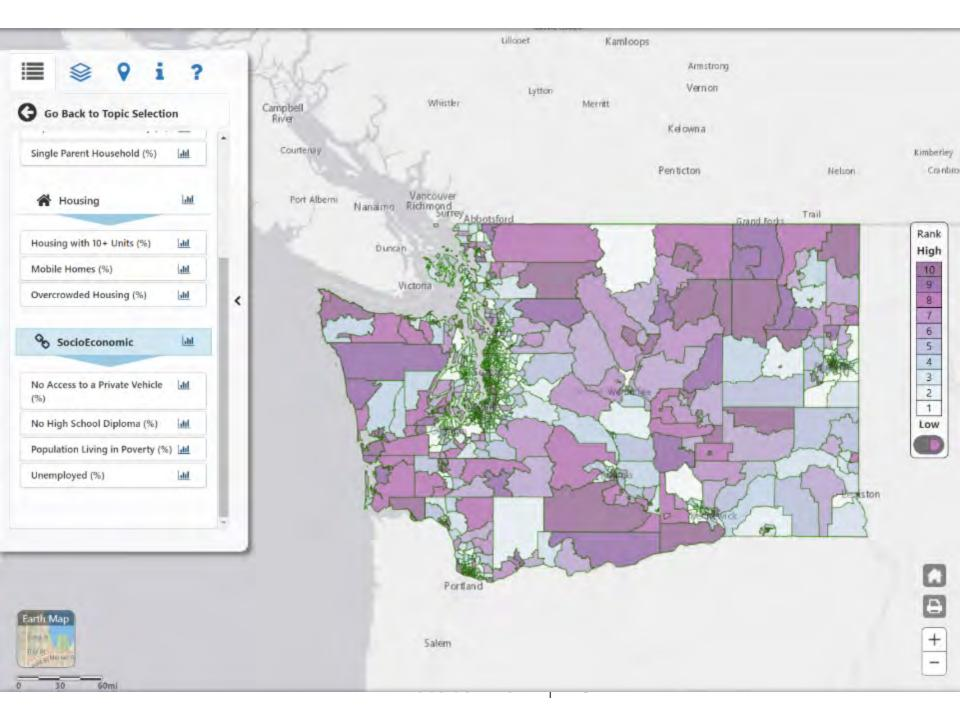


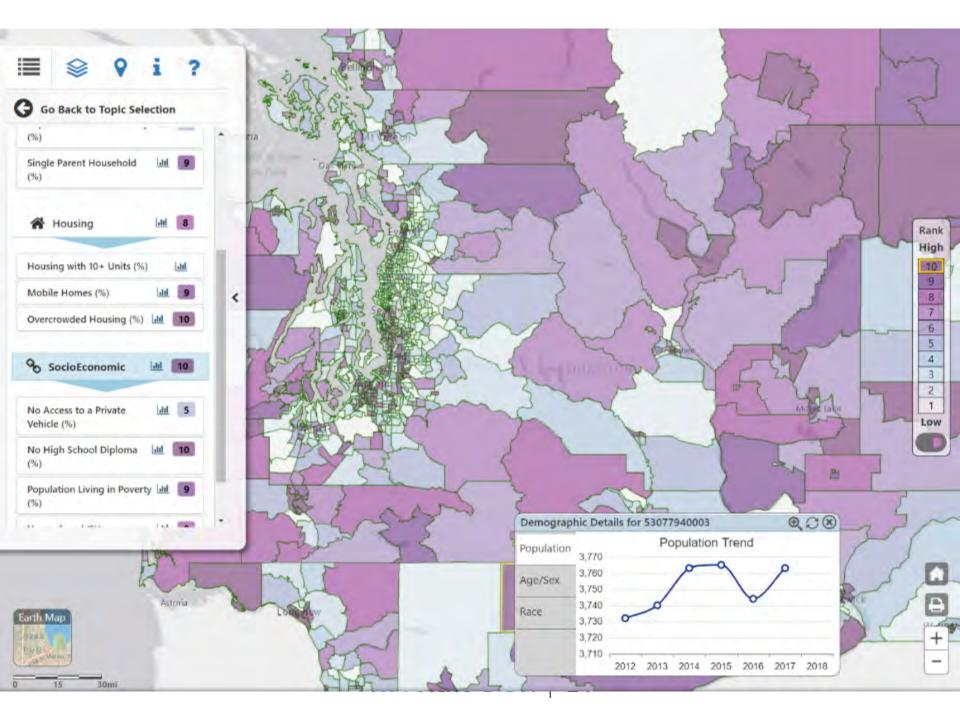




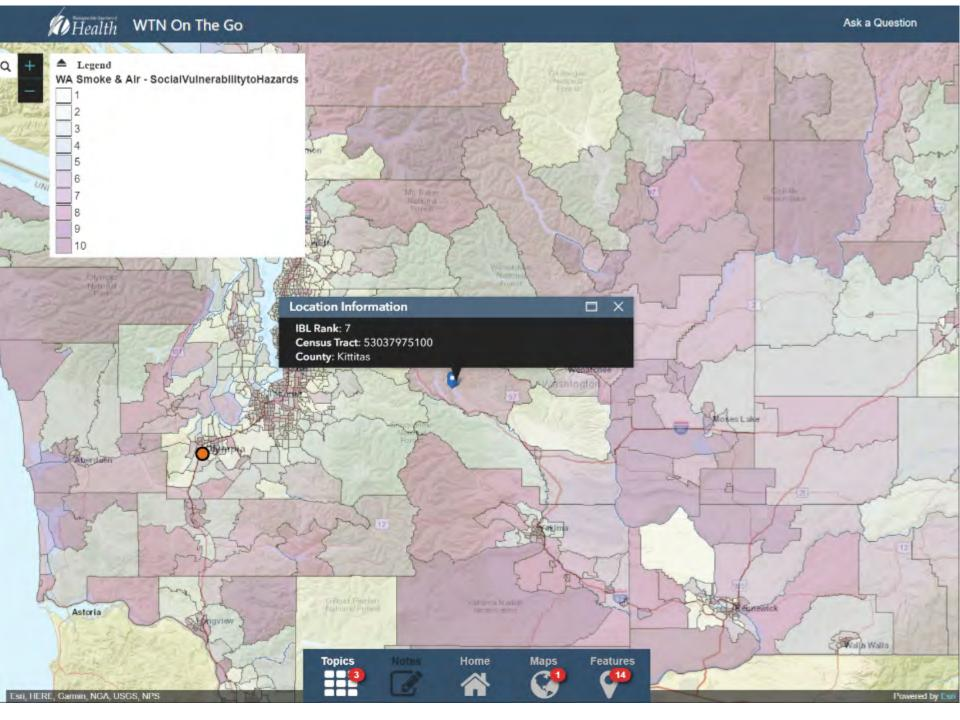


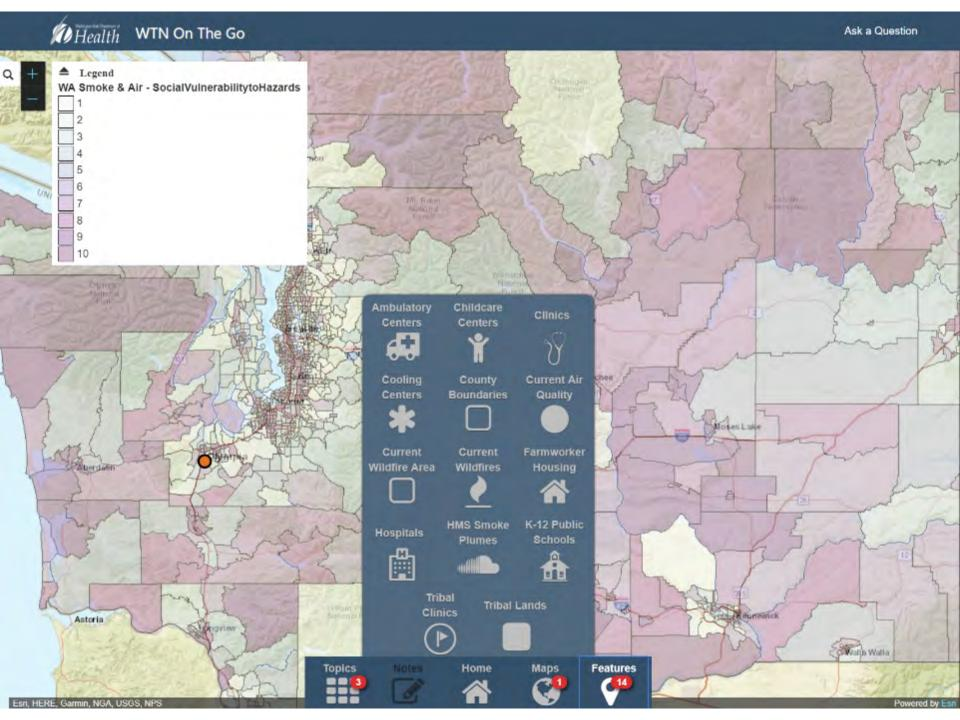


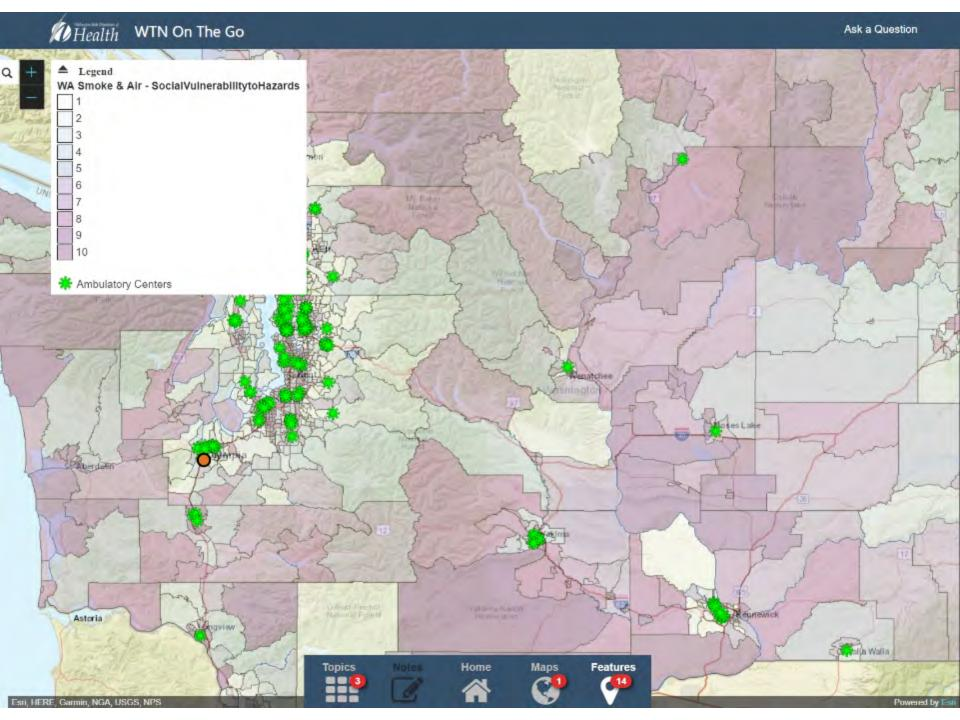


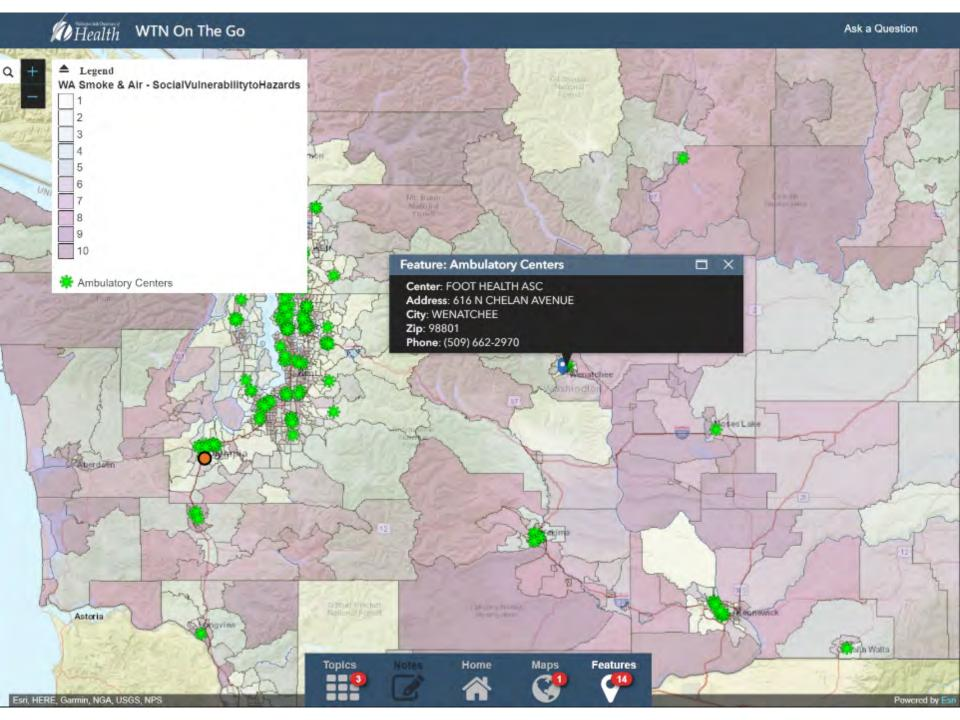


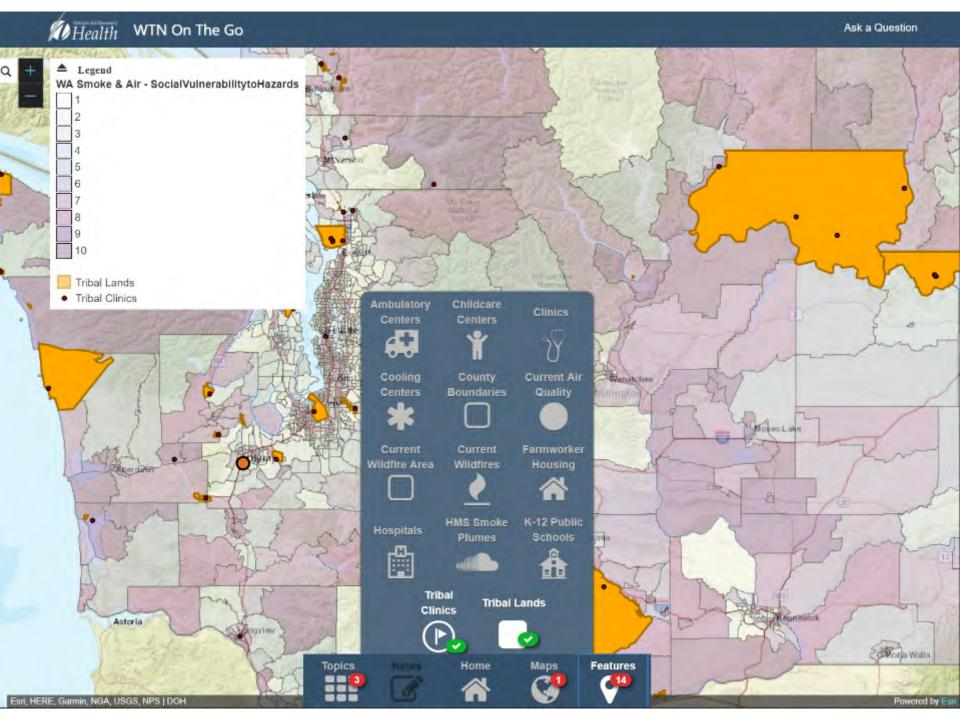
WILDFIRE SEASON EXAMPLE

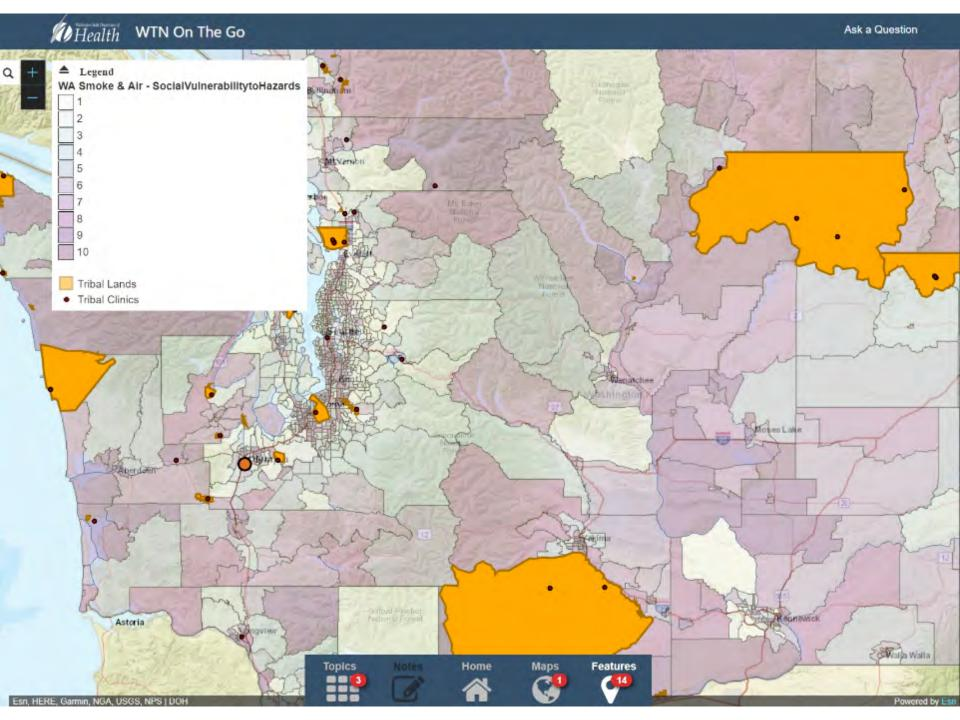


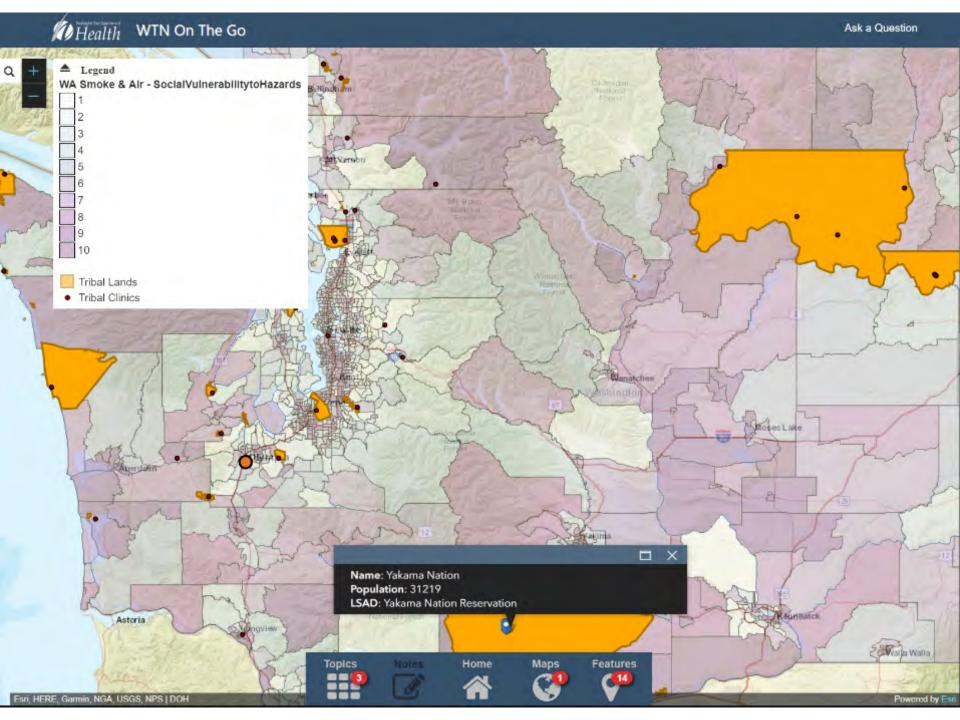


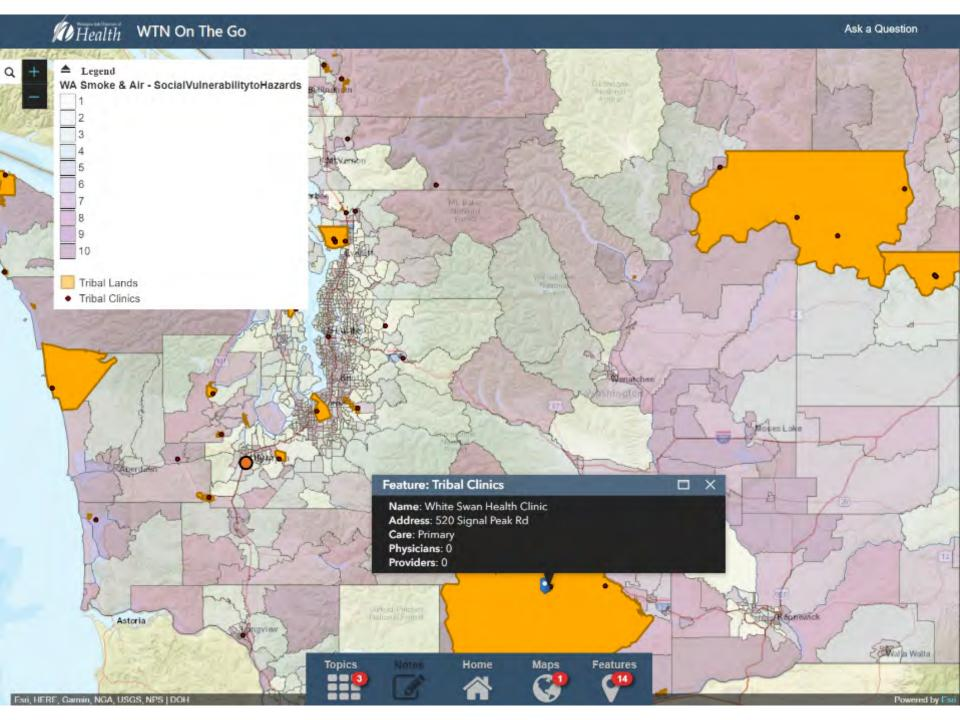




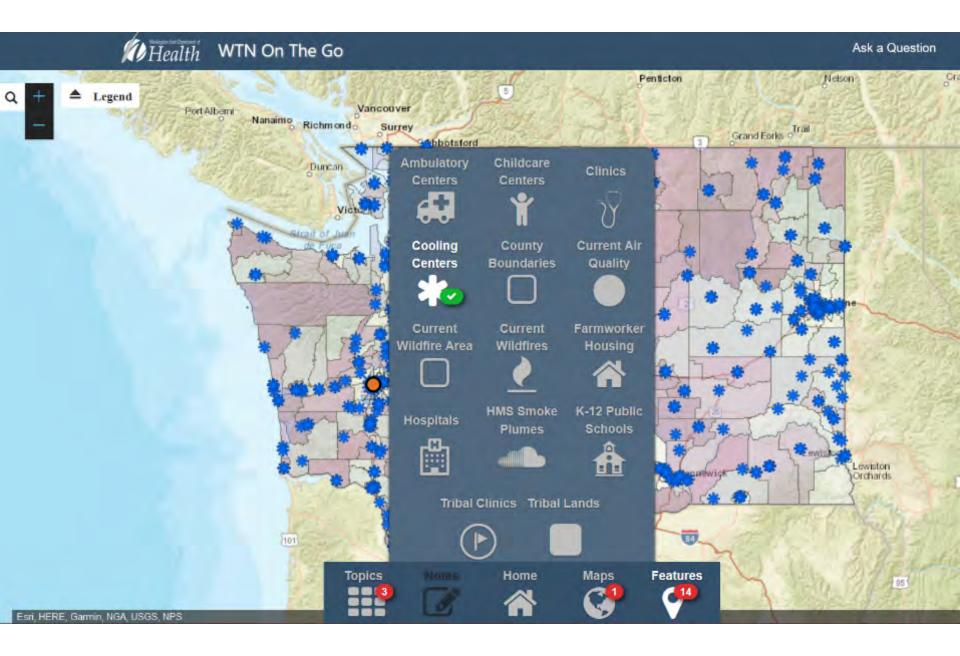




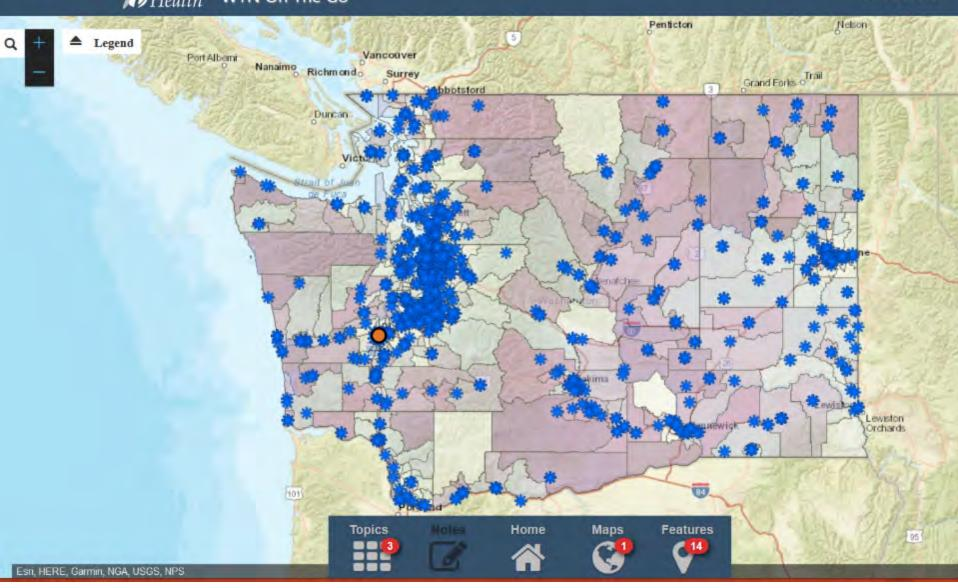




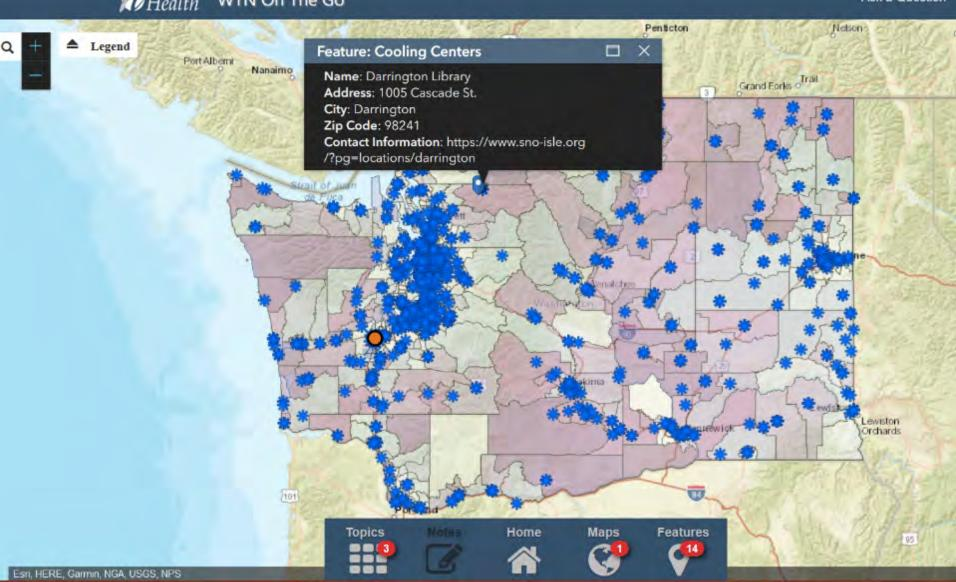
EXTREME HEAT DAY EXAMPLE



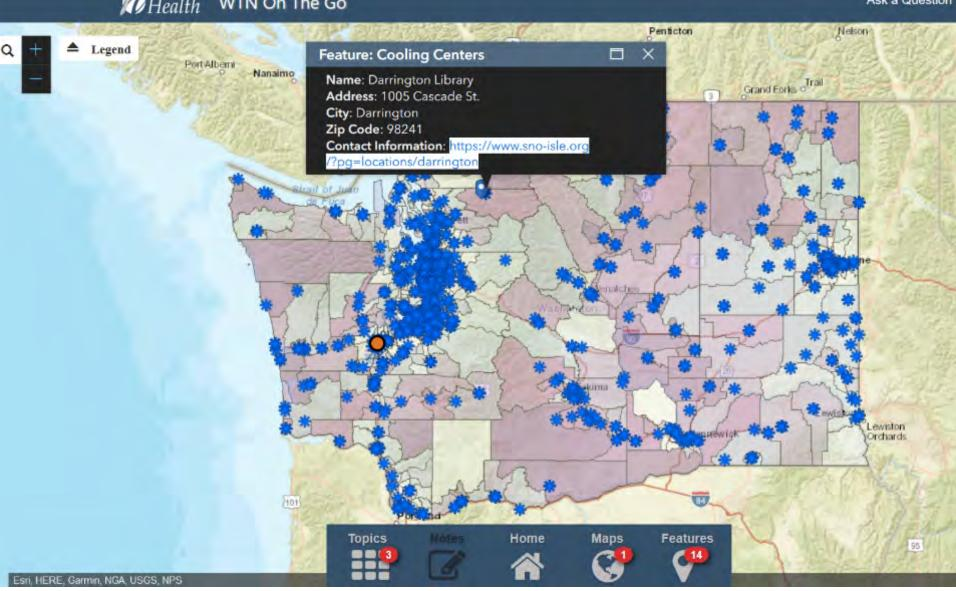


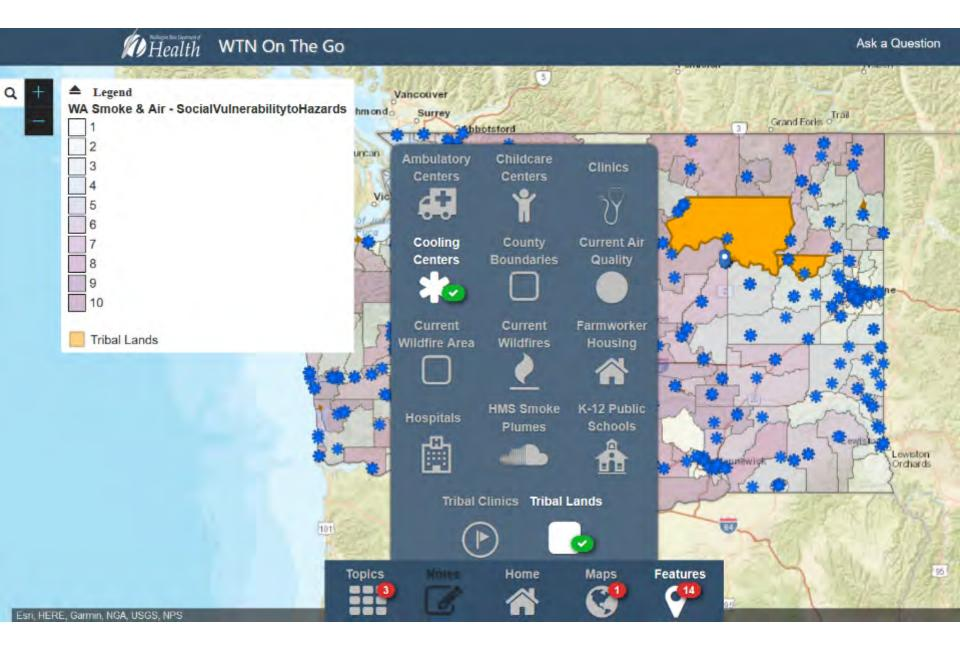


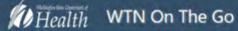


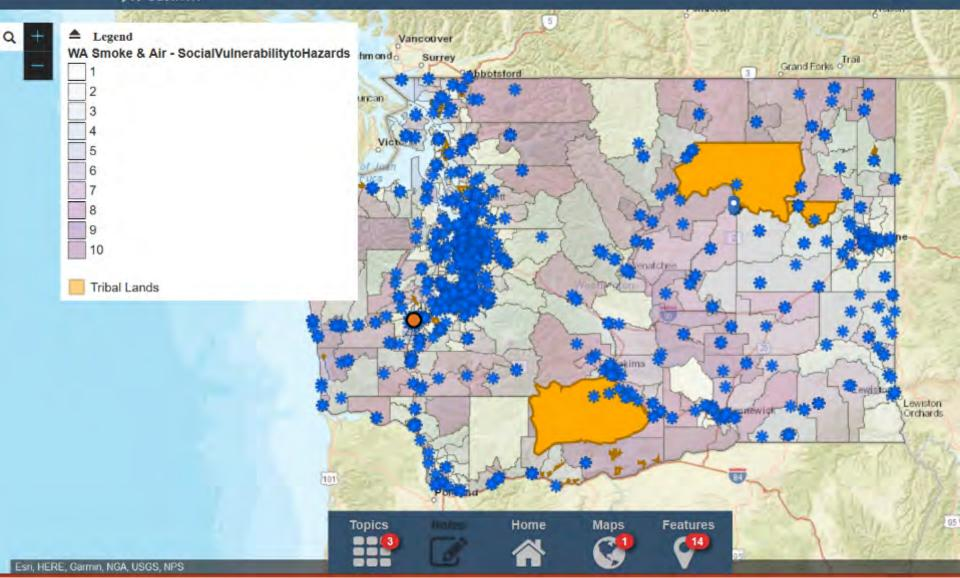












Questions?



Kennly Asato 360-236-4087

Kennly.Asato@doh.wa.gov

Lauren Freelander 360-236-3246

Lauren.Freelander@doh.wa.gov

